

07th October 2014

Att: Ekurhuleni Metropolitan Police Department

Special Events

Dear Sir / Madam

The Gallopers Athletic Club in partnership with the Central Gauteng Athletics request your approval to host the **Pick n Pay Junior Series 5km & 2,5km** road race from **Phumula Secondary School** in **Phumula**, **Roodekop** on Saturday 25th

October 2014 starting at 08h00. We are expecting about 1800 runners and there is a cut off time of 2 hours and 30

minutes therefore we expect the last runner to complete the event at 10h30.

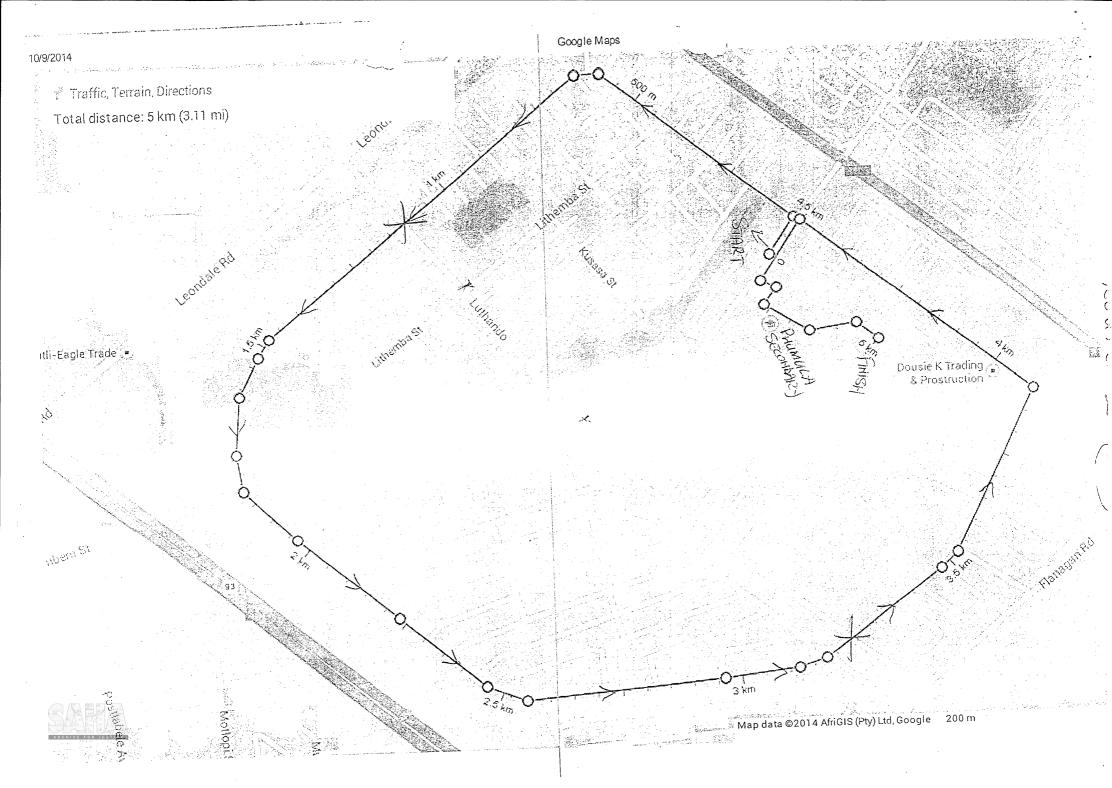
Our club is asking for traffic assistance throughout the event and we will provide marshalls at each intersection. A detailed map of the routes is attached.

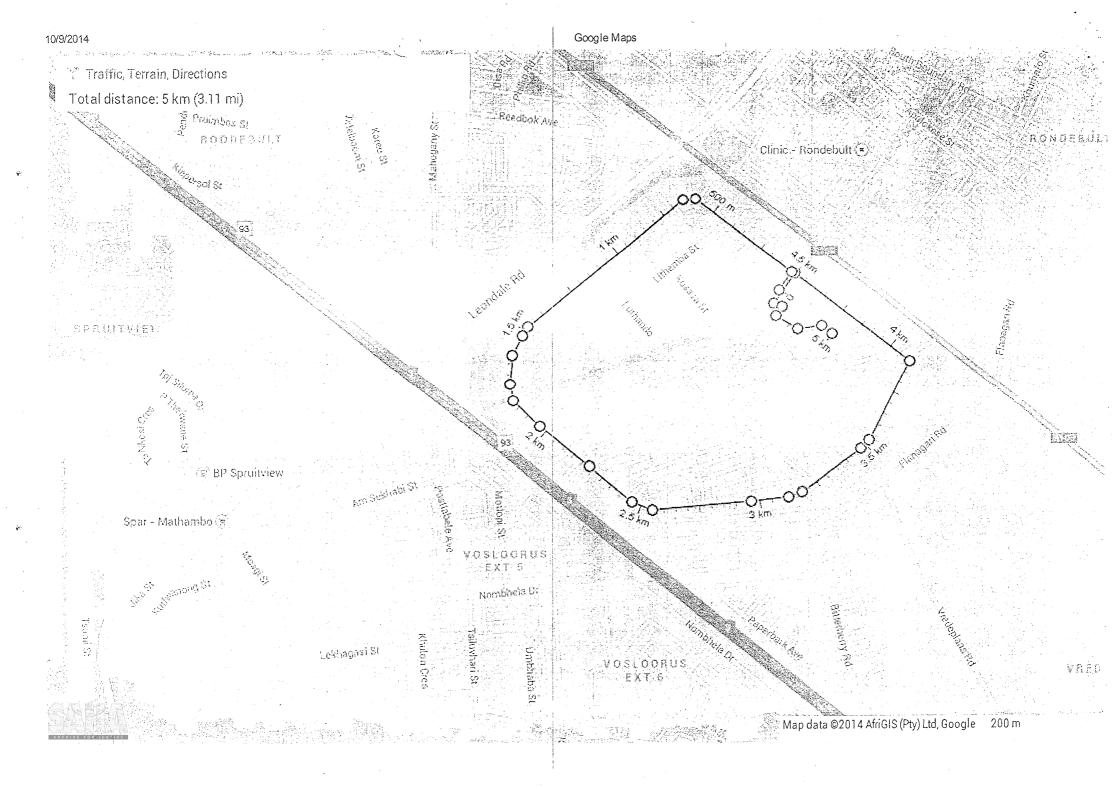
We would like to assure you of our assistance and likewise your co-operation is greatly appreciated.

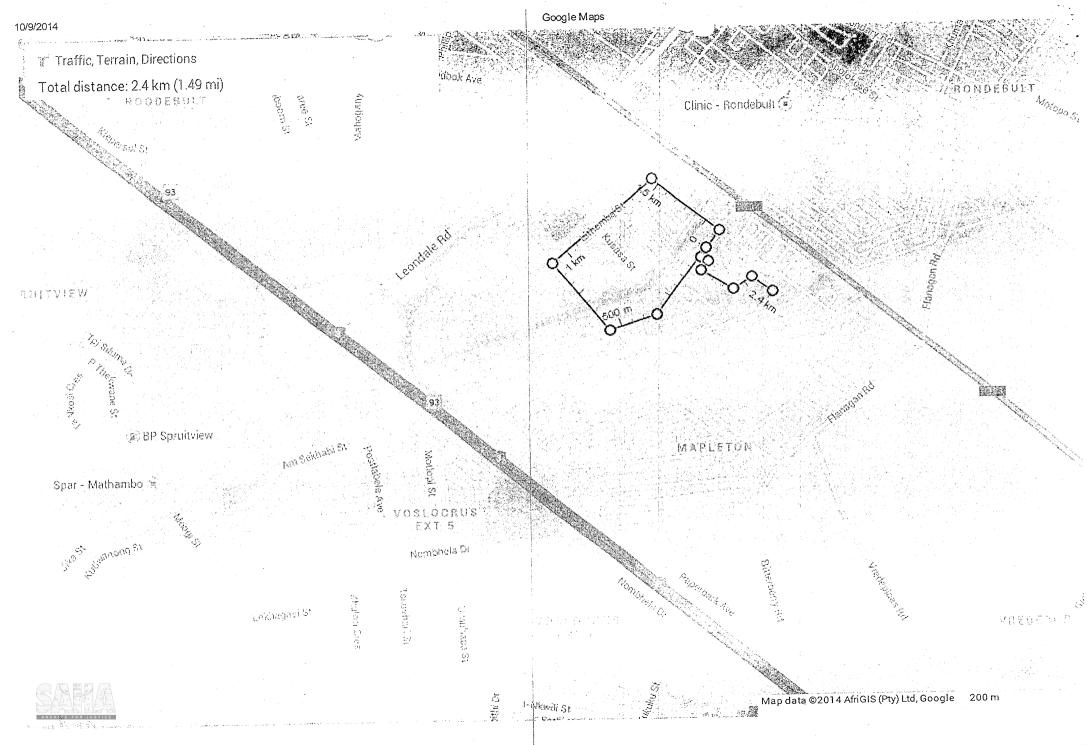
Yours truly,

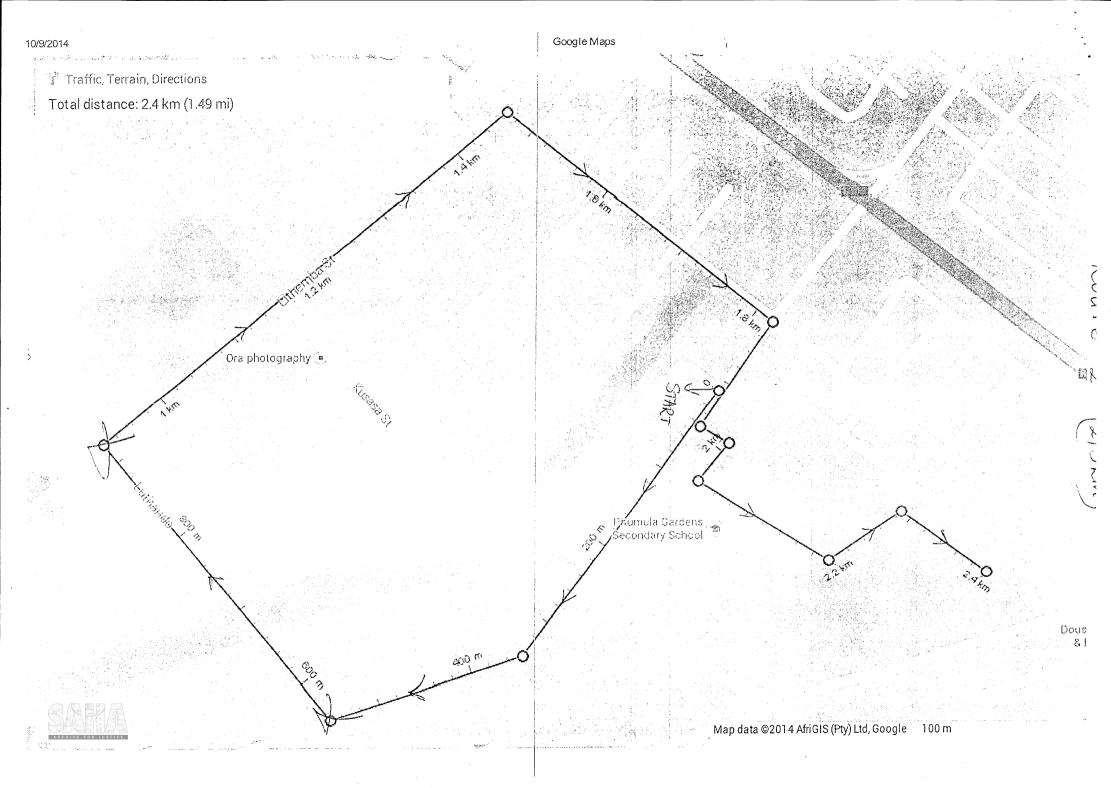
Lucky Miya













Pick n Pay Junior Series 5km Route Description:

Race start at Ndiphe Street c/o Palm Close and athletes facing eastern direction

Turn left to Luvuyo Street

Proceed on Luvuyo Street pass Willow Cresent

Continue on Luvuyo Street and pass Lithemba Street

Continue on Luvuyo Street and cross over Luthando Street

Continue on Luvuyo Street pass Olive, Cherry and Phumula Gardens Primary all on the left hand side

Proceed on Luvuyo Street pass Ndiphe Street and Pringle Pear Street

Continue on Luvuyo Street pass Beefwood Street

Proceed on Luvuyo Street and cross over Luthando Street

Continue on Luvuyo Street and pass Cactus Street

Turn left on Sisal Street

Continue on Sisal Street

Turn left on Ndiphe Street

Turn left into School gate and finish on the track field.

5km Water Point

One water station at 2km and one at 3,7km





Pick n Pay Junior Series 2,5km Route Description:

Start on Ndiphe Street c/o Palm Close and athletes facing western direction
Turn right on Luthando Street
Turn right on Lithemba Street
Continue on Lithemba Street pass Kusasa Street

Turn right to Luvuyo Street

Continue on Luvuyo pass Willow Crescent

Turn right on Ndiphe Street

Turn left into School gate and finish on the track field.

2,5km Water Point

One Water Station at 1,4km





5km JUNCTION PLAN

No.	Junction	Marshalls	Metro Official
1	Cnr Ndiphe Street & Luvuyo Street	2	1
2	Willow Crescent	1	
3	Willow Crescent	1	
4	Lithemba Street	1	
5	Luthando Street	2	1
6	Olive Street	1	
7	Cherry Street	1	
8	Ndiphe Street	1	
9	Pringle Pear Street	1	
10	Unknown Street	1	
11	Beefwood Street	1	
12	Luthando Street	2	1
13	Cactus Street	1	
14	Cnr Luvuyo Street & Sisal Street	2	
15	Ndiphe Street	1	1
16	School Gate	1	
		20	4





2,5km JUNCTION PLAN

No.	Junction	Marshalls	Metro Official
1	Cnr Ndiphe Street & Luthando Street	2	1
2	Cnr Luthando Street & Lithemba Street	2	1
3	Kusasa Street	2	
4	Unknown Street	1	
5	Unknown Street	1	
6	Luvuyo Street	2	
7	Cnr Luvuyo Street & Ndiphe Street	2	1 .
		12	3

